# 15<sup>th</sup> European Cave Rescue Meeting

# Rudice, Moravian karst, Czech Republic



Organized by the Cave Rescue Service of the Czech Speleological Society on behalf of the European Cave Rescue Association

# ECRA Meeting 29.9. – 2.10.2022

# Pre-Meeting 28. – 29.9.2022











# **TABLE OF CONTENTS**

INTRODUCTION	3		
TIME FRAME	4		
PROGRAM	4		
MAIN TOPICS	5		
Technical workshop	5		
Medical workshop	5		
Cave diving exercise	5		
Passage enlargement workshop	5		
10 years ECRA and 40 years CRS CSS	6		
General Assembly	6		
PRESENTATIONS	6		
VENUE	7		
PARTICIPATION FEE	8		
ONLINE REGISTRATION	8		
BOOKING OF EXCURSION	8		
CHECK IN	8		
OFFICIAL LANGUAGE	8		
MEETING DOCUMENTATION			
ARRIVAL AND DEPARTURE			
ACCOMMODATION			
MEAL AND DRINKS			
LETTER OF INVITATION			
SECURITY WARNINGS			
COVID-19 – current information			
VISA			
CURRENCY			
POWER SUPPLY AND POWER PLUGS			
WLAN			
PICKUP SERVICE			
HELP DESK			
MEETING OFFICE – INFO POINT / CHECK IN			
PRE-MEETING			
General Information	-		
Ex-01 Stará Amatérská Cave – Sporty Tour Ex-02 Výpustek Cave – Show Cave			
Ex-02 Vyposlek Cave – Snow Cave Ex-03 Rudické propadání Cave – Sporty Tour			
Ex-03 Punkva Caves & Macocha Abyss – Show Cave			
PARTNERS			
ORGANISING COMMITTEE			
CONTACTS			
APPENDIX 1 – The Region of Moravian karst			
APPENDIX 1 – The Region of Moravian Karst			
APPENDIX 3 – 40 years of CRS CSS 1982 – 2022			
APPENDIX 5 – Auspices of the General Directorate of Fire Rescue Service of the Czech Republic 4			
APPENDIX 6 – Auspices of the Governor of the South Moravian Region			
APPENDIX 7 – Auspices of the Union Internationale de Spéléologie			
NOTES	. 49		



# INTRODUCTION

The **15<sup>th</sup> European Cave Rescue Meeting** is going to take place in **Rudice, Moravian Karst, Czech Republic** from September 29<sup>th</sup> till October 2<sup>nd</sup>, 2022. Pre-Meeting from September 28<sup>th</sup> till 29<sup>th</sup>, 2022.



This meeting is organized by the <u>Cave Rescue Service</u> (CRS) of the <u>Czech Speleological Society</u> (CSS) on behalf of the <u>European Cave Rescue Association</u> (ECRA).

This meeting will take place under the auspices of the <u>General Directorate of Fire Rescue Service of the Czech Republic,</u> <u>Governor of the South Moravian Region,</u> <u>Union Internationale de Spéléologie</u>.

The focus will be on the interaction of different disciplines in cave rescue and changing the doctrine and philosophy of cave rescue by striving to use as little material as possible.

We will also present cooperation Cave Rescue Services of the Czech Speleological Society with other subjects from the Integrated Rescue System of the Czech Republic.

We hope that the epidemiological situation will allow us to hold a meeting and that we will meet in large numbers. The program will offer workshops on technical topics, passage widening, a diving exercise and medical aspects.

During the Pre-Meeting you can enjoy speleology, we have prepared interesting excursions for you.

For last minute changes you may visit our website <u>www.caverescue.eu</u> or send us an email on <u>info@caverescue.eu</u> in case of any question.

#### Please note the date for ECRA meeting in your diary!

We look forward to meeting you in the Moravian Karst The Organizing Committee



# TIME FRAME

	Tue 27.09.	Wed <b>28.09.</b>	Thu <b>29.09</b> .	Fri <b>30.09</b> .	Sat 01.10.	Sun 02.10
Pre-Meeting	×	Excursions	Excursions			
ECRA Meeting 2022			1	Opening Sessions	GA Sessions Party	>

### **PROGRAM**

#### Subject to change

		General D. NOVOSEL	Tech Comm G. CONTI	PEn Comm W. ZAGLER	Med Comm D. A. NAGY	<b>Div Comm</b> R. ANŽIČ	Dur.
Thur 29		Arrival					
Sep	19:00 - 20:30	Dinner					1:30
Fri	07:30 - 09:00	Breakfast /	Check-in at	Meeting O	fice (see open	ing hours)	1:30
30	09:00 - 10:00	Opening	→R1				1:00
Sep	10:00 - 12:00			<b>Bad air</b> Theory	→R1	11:00-18:00	2:00
	12:00 - 13:30	Lunch & visit of	Cave and Fire Res	2		Cave Diving exercise	1:30
	13:30 - 15:30			Demonstration enlargement	of passage	7h →Water	2:00
	15:30 - 16:00	Break					0:30
	16:00 - 18:00		CAVE GPS Practice →OutD		Medical WS →R2	-	2:00
	18:15 - 19:00	Your Contribution	ns →R1				0:45
	19:00 - 20:30	Dinner					1:30
	20:30 - 22:00	Your Contribution	ns →R1				1:30
Sat	07:30 - 09:00	Breakfast					1:30
1	09:00 - 10:00	General Assemi	alv				1:00
Oct	10:00 - 12:00	Scheral Assertion	WS: Simulation of Theory →R1	i joint efforts duri	ng cave rescue o	operation	2:00
	12:00 - 13:30	Lunch & visit of	Cave and Fire Res	cue Station for th	hose interested	12:00-18:00	1:30
	13:30 - 17:30		Elevate stretcher without rigging		Medical WS →R2	Cave diving workshop	4:00
			Practice →OutD			6h →R3	
	17:30 - 18:00	Break					0:30
	18:00 - 18:30	40y Czech cave					0:30
	18:30 - 19:00	ECRA turns ten	, Pete Allright →R1				0:30
	19:00 - 20:30	Dinner					1:30
	21:00 -	Party	→R1				
Sun	07:30 - 09:00	Breakfast					1:30
2 Oct		Departure	>				

Oct		
DurDuration	Div Comm Cave Diving Rescue Commission	Location:
	Med Comm Medical Commission	→OutD Outdoor
	PEn Comm Passage Enlargement Commission	→R1R3Room 13
	Tech Comm Technical Commission	→WaterWatercave, Openwater





# **MAIN TOPICS**

#### **Technical workshop**

TheorySimulation of Joint efforts during Cave rescue operationPracticalCAVE GPS, Elevate stretcher without rigging

**Giuseppe CONTI**, Chairperson of the Technical Commission e-mail: <u>technical-commission@caverescue.eu</u>

#### **Medical workshop**

TheoryBad air (together with Pen)PracticalMedical workshop

**Denes Akos NAGY**, Interim Chairperson of the Medical Commission e-mail: <u>medical-commission@caverescue.eu</u>

Katrin HABEGGER, Vice Chairperson of the Medical Commission e-mail: <a href="mailto:medical-commission@caverescue.eu">medical-commission@caverescue.eu</a>

#### **Cave diving exercise**

Theory	Experiences exchange etc.
Practical	Cave diving rescue exercise - exercise with stretchers
	- communication behind the sump
	- basic medical practice

**Robert ANZIC**, Chairperson of the Cave-diving Commission e-mail: <u>cavediving-commission@caverescue.eu</u>

#### Passage enlargement workshop

- Theory Bad air (together with Medical) Techniques used in CRS CSS
- Practical Demonstration of passage enlargement

**Werner ZAGLER**, Chairperson of the Passage Enlargement Commission e-mail: <u>pec@caverescue.eu</u>



#### 10 years ECRA and 40 years CRS CSS

Presentations on both organizations are being prepared to mark the two anniversaries.

#### Pete ALLWRIGHT – Honourable member, Roman ŠEBELA

#### **General Assembly**

Agenda will be distributed latest on 1<sup>st</sup> August 2022.

### PRESENTATIONS

All presentations and documents should be written in English language.

Members / participants have opportunity to present important achievements in cave rescue and cave rescue operations.

- Please Note: We especially encourage newcomers in ECRA to present their service, structure, and operational history.
- Time for each presentation will be max. 15min. In a case a presenter needs more time since he wants to present very important topic, the organizer can decide and allow more time.
- → For the smooth running of the meeting, we kindly ask that you send us your presentations till 23<sup>rd</sup> September.

The email for sending your presentations is info@caverescue.eu.



### VENUE

Rudice (district Blansko), Moravian karst, Czech Republic  $\rightarrow$  <u>Google Maps</u>  $\rightarrow$  <u>https://www.rudice.cz</u>

For more information see Appendix 2.



Rudice is a village with an iron and mining tradition, the origin of which dates to 1247. It lies in the central part of the Moravian Karst at an altitude of 490 to 530 m. The surroundings of Rudice are among the most romantic places in the Moravian Karst.

Meeting Location:

House of Culture 3 Meeting Rooms at place, next close in a village restaurant, speleo bar, outdoor seating



Exercise area:

Rudice sinkhole and surroundings





# **PARTICIPATION FEE**

The participation fee is EUR 60, payable in cash upon check in of the participant.

We also offer the opportunity to pay the participation fee in Czech Crowns. The amount of the fee will be according to the current exchange rate CZK to EUR.

The participation fee includes accommodation, breakfast, lunch, and dinner during the ECRA Meeting.

Drinks go at your own expense.

The participation fee doesn't include costs for the Pre-Meeting. Upon prior agreement, we can offer free accommodation.

# **ONLINE REGISTRATION**

For registration go to: https://caverescue.eu/registration-form-ecrm-2022/

Registration DEADLINE is September 18th, 2022 (Pre-Meeting & ECRA Meeting).

Please note that online registration is no longer possible after this deadline.

# **BOOKING OF EXCURSION**

Please register the excursions you are interested in together with the registration for the ECRA Meeting.

Later reservations for excursions can only be made by email <u>helpdesk@caverescue.eu</u> (only if you are already registered for the ECRA Meeting). **Registration DEADLINE is September 18th, 2022.** 

For further details see chapter PRE-MEETING, page 15.

### CHECK IN

Check in will take place in the House of Culture (Dělnický dům) lobby.

For more details see "Meeting Office".

# **OFFICIAL LANGUAGE**

The official language of the European Cave Rescue Meeting and Pre-Meeting is English. Simultaneous translation into other languages will not be available.

# **MEETING DOCUMENTATION**

After the meeting you will get the collected minutes, reports, and presentations.





# ARRIVAL AND DEPARTURE

All variants are possible for arrival - own car, bus, train, plane.

#### Brno Airport (BRQ):

Small International airport very close to Brno.

#### Prague Airport (PRG):

International airport about 230 km far away from Brno City center.

#### Vienna Airport (VIE):

International airport about 150 km far away from Brno City center.

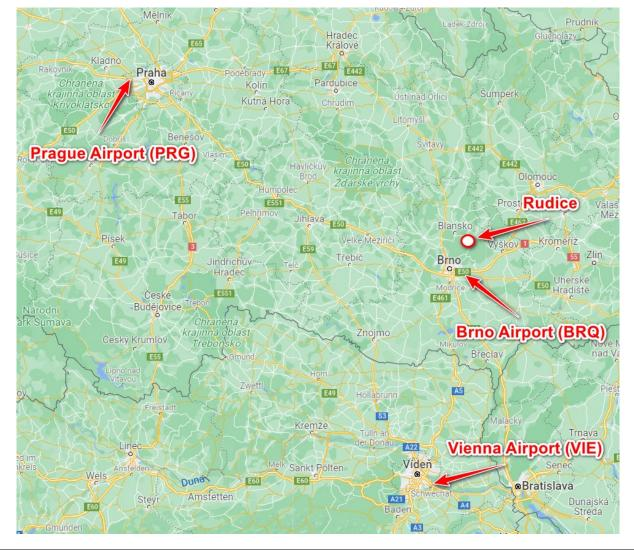
There are regular bus / train lines from Prague and Vienna airports (see Flixbus, RegioJet, etc.)

#### By BUS:

Flixbus	https://www.flixbus.cz/
Student Agency	https://www.studentagency.cz/
By Train:	
České dráhy	https://www.cd.cz/
<b>–</b> • • • •	

RegioJet

https://www.regiojet.com/





# ACCOMMODATION

Provided by the organizers: (included in the participation fee)

Accommodation in a temporary camp in the village .:

- large tents including camp beds please bring your own sleeping bag and pads
- area for own tents is also available please take your own campsite equipment

We will also provide a small "caravan park".



Alternatives: (not included in the participation fee) - for more details see Appendix 4

Cottage or apartment in the car camp Olšovec, Jedovnice - https://www.olsovec.cz/

Guesthouse Olmeca - https://penzionolmeca.estranky.cz/

If you are interested, contact Helpdesk as soon as possible. Our advance booking is valid until June 30<sup>th</sup>, 2022.

We cannot guarantee this accommodation after this date.

Accommodation capacity is limited.

### MEAL AND DRINKS

Participants will eat in the restaurant directly in the building where the meeting will take place (breakfast, lunch, and dinner). Vegetarian food will be available, ordering is required upon registration. Also "Speleo Bar" will be available during afternoon and night.

# LETTER OF INVITATION

If needed, the participants can request a Letter of Invitation by e-mail: <u>helpdesk@caverescue.eu</u>

# **SECURITY WARNINGS**

No specific warnings for Czech Republic. Public safety in Czech Republic is very high.



# **COVID-19 – current information**

No registration before arrival is required now - https://covid.gov.cz/en/

See detailed information about possibilities and obligations of foreigners when entering the Czech Republic at the web of the Ministry of Health – <u>https://covid.gov.cz/en/</u>

# VISA

No visa is required from citizens of the European countries.

See details on visa requirements on web site of Ministry of Foreign Affairs of the Czech Republic – <u>https://www.mzv.cz/jnp/en/</u>

Please consult the Czech Embassy in your country if in doubt.

# CURRENCY

Czech Crown ..... CZK


EUR 1 = 24,725 CZK (June 21<sup>st</sup>, 2022)

There are several currency exchanges in Brno city center close main train station – direction to street Masarykova.

Money withdrawal from ATM is possible:

- in Brno city center close main train station and bus station
- in Blansko (10 km from Rudice)
- in Jedovnice (3,5 km from Rudice)

# **POWER SUPPLY AND POWER PLUGS**



For more details see - https://en.wikipedia.org/wiki/Mains electricity by country

### WLAN

Available for free in restaurant, meeting room and camp site. Connection information will be on the bulletin board next to the Info Point.



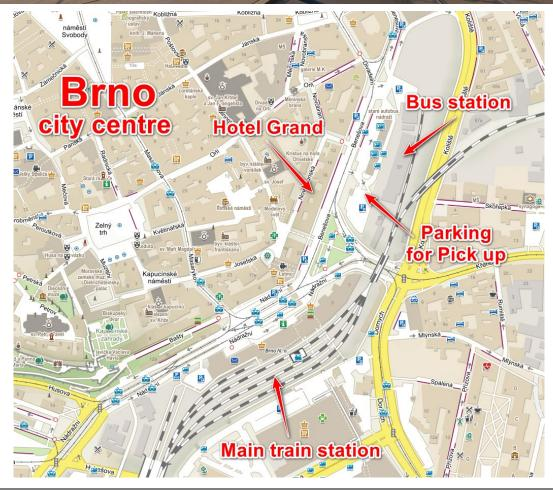
# **PICKUP SERVICE**

We will provide free transfer to the meeting location from:

- Brno Airport
- Brno City center Main train station (parking lot opposite the Grand Hotel)
- Brno City center Bus station (parking lot opposite the Grand Hotel)

If a pickup service is needed, please book when registering for the meeting and send an e-mail with the additional information to <u>helpdesk@caverescue.eu</u> – date and time of arrival, date and time of departure, flight number, bus / train connection number, I travel together with ..., any extra requirement?







### **HELP DESK**

If you have any questions, please contact the Helpdesk.

Help Desk	+420 777 082 641	helpdesk@caverescue.eu	
Libor MATUŠKA	+420 603 936 689	libor.mattes@gmail.com	
Sebastian KOVAČIČ	+420 737 256 651	<u>s.kovacic@seznam.cz</u>	(excursions info)
Roman ŠEBELA	+420 721 900 970	roman.sebela@seznam.cz	

# **MEETING OFFICE – INFO POINT / CHECK IN**

It will be located in the entrance hall of the House of Culture. Rudice 38, 679 06 Rudice (district Blansko)  $\rightarrow$  <u>Google Maps</u>

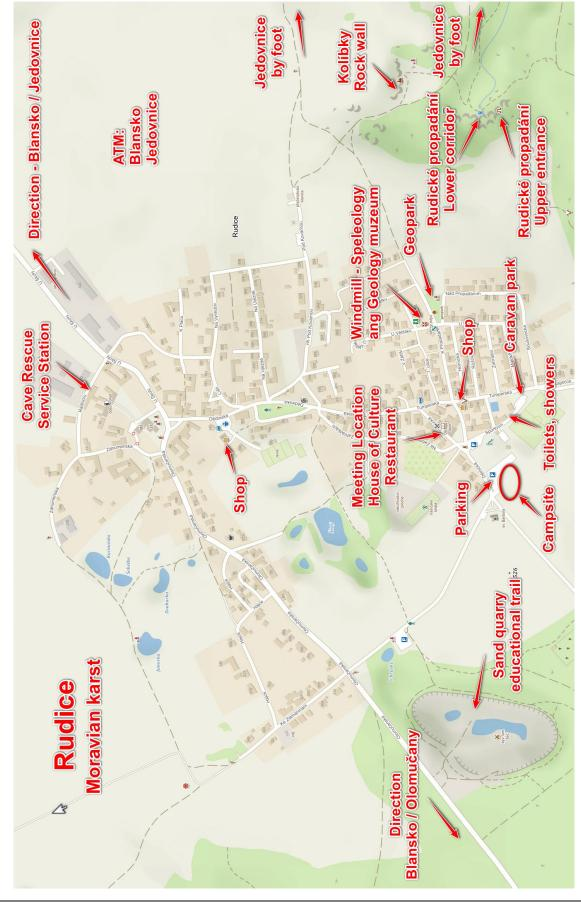


**Opening Hours:** 

Wednesday:	08:00 - 11:00	Pre-Meeting – Excursion check in
Thursday:	08:00 - 10:00	Pre-Meeting – Excursion check in
Thursday:	18:00 – 22:00	ECRA Meeting – Check in
Friday:	07:30 - 20:00	ECRA Meeting
Saturday:	07:30 - 20:00	ECRA Meeting
Sunday:	07:30 – 12:00	ECRA Meeting



Orientation map of Rudice and surroundings:







# **PRE-MEETING**

#### Time schedule

Date	Tour ID	Excursion Title	Highlights
Wed, 28.09.2022	Ex-01	Stará Amatérská Cave	Sporty Tour
	Ex-02	Výpustek Cave	Show Cave
Thu, 29.09.2022	Ex-03	Rudické propadání Cave	Var. A – Sporty Tour
			Var. B – Underground Canyoning
	Ex-04	Punkva Caves & Macocha Abyss	Show cave & Short trip

#### **General Information**

Accommodation	same as for the main event – see Accommodation (camping, bunk beds, toilets, washroom, shower) or Alternative Accommodation (not included in the participation fee)
Food / Drink	At participants own expense
Costs	See at the events below
Included	Tent place and camp beds
	Transport for excursions
Not Included	Costs of the Tours
	Food and Drinks
	Alternative Accommodation
Booking	Registration for excursions is required, please book together with registration
	for the ECRA meeting – <u>https://caverescue.eu/registration-form-ecrm-2022/</u>
	Later reservations for excursions can only be made by email
	helpdesk@caverescue.eu (only if you are already registered for the ECRA
	Meeting). Registration DEADLINE is September 18th, 2022

# Check-in for Excursions at the "Info Point" is required no later than 15 min. before "Departure Time".

For more questions send an e-mail to helpdesk@caverescue.eu



#### Ex-01 Stará Amatérská Cave – Sporty Tour

Tour-Id Excursion Title Date Difficulty Duration (total) Highlights Meeting point Departure Time Back at the starting point Max. number of participants Short description Ex-01 Stará Amatérská Cave Wednesday, 28.09.2022 medium 6 h Water passages, fine stalactite decorations Rudice – Info Point Group A at 9:00 and Group B at 10:00 15:00 and respectively 16:00 two groups each 10 people maximum The cave is located on the Ostrov plateau below the top of Simonův vrch (Simon's Hill) I and it presents just a part of the longest cave system in Czech republic – Amatérská cave system, 44 km long.

The entrance to the cave is from the bottom of the Cigansky sinkhole. The entrance shaft, 110 m deep (ladders), descends to the Vstupní dóm (Entrance Dome) and then the Kruhový dóm (Circular Dome), then to the Sintrová síň (Sintra Hall) and later to the massive Dóm Objevitelů (Discovery Dome) (90 x 30 x 30 m). Its floor is covered with floor sinter and stalagmite piles. Under the clay and gravel slope flows the underground river – Bílá voda (White Water). It has carved a significant, about 1 km long passage from the inflow siphon from the cave 13C to the low, 300 m long semi-siphons of the active bypass (Obtok) and the outflow siphon. The cave also includes the Přítoková chodba (Tributary Passage), 250 m long, with fine stalactite decoration in places (over 100 m high Variety Chimney) and the Povodňová chodba (Flood Passage) serving as the flood outlet of the Bílá voda River. It also has rich stalactite decoration. The total length of all corridors is about 2600 m.

The cave was discovered on 18 January 1969 by the Plánivská speleological group. During a flood in August 1970, the cavers Milan Šlechta and Marko Zahradníček died tragically.







EUR 30, Included – guide service and collective material, transport Not included. At your own expense. Water in cave isn't drinkable No overnight stay during the tour By own cars / transport provided by organizers From Rudice to the parking place 11 km From parking place to the cave entrance 1.3 km At check in before tour, cash only Book together with registration for the ECRA meeting https://caverescue.eu/registration-form-ecrm-2022/

Approx 20 min. from the parking 4 h 7° C 120 m Standard cave equipment + equipment for waist-high water walking (neoprene socks and "Long John"), SRT kit for self-protection on 40+ m fixed ladder ➔ Is to be brought along yourself

49.3953353N, 16.7703350E 49.3944119N, 16.7588469E https://en.wikipedia.org/wiki/Amatérská Cave

Price Food and drinks Accommodation Transfer

Payment Registration

Cave Tour:

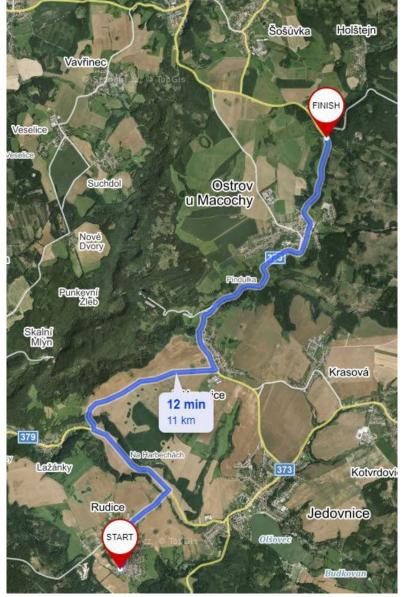
Walk time to the cave Time in cave Temperature in cave Denivelation of the cave Equipment needed

GPS:

Parking Entrance of the cave Link



#### From Rudice to the parking place:

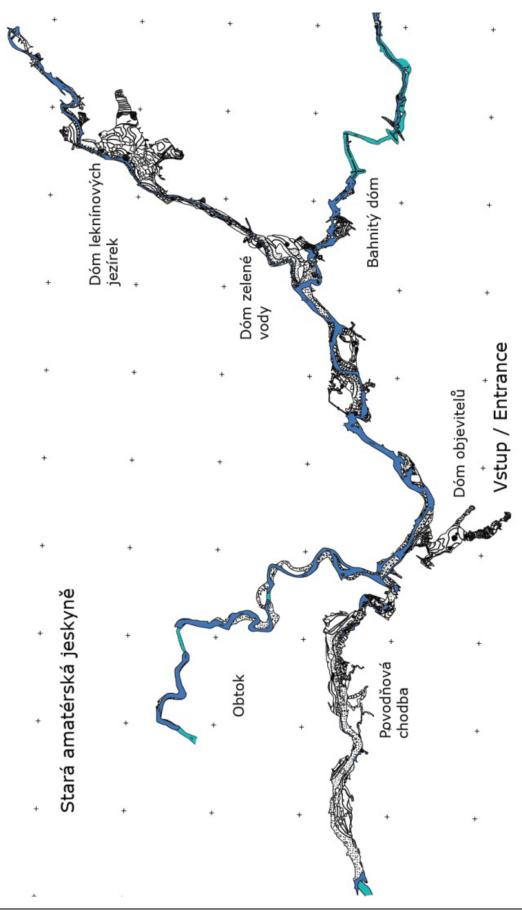


From parking to cave entrance:











#### Ex-02 Výpustek Cave – Show Cave

Tour-Id Ex-02 **Excursion Title** Ex-02 Výpustek Cave Wednesday, 28.09.2022 Date Difficulty Show cave Duration (total) 3 h Highlights Underground factory from World War II and socialist army secret command post Meeting point Rudice - Info Point **Departure Time** 10:30, guided entry to the cave is at 11:00 Back at the starting point 13:00 Max. number of participants 30 Short description The Výpustek Cave near the village of Křtiny is a wide and unique underground system created many centuries ago. Nevertheless, its areas were significantly affected by phosphate clay exploitation and activities of the Czechoslovak and German armies during the 20th century. In the 60's an underground fallout shelter and a secret command post were created in one of the corridors. Visitors will learn about the whole history of this unique cave, including a "fallout shelter" - a secret underground headquarter, which in 1961 the Czechoslovak People's Army built inside the cave (about 200 meters long), as a separate facility, in case of war.







Price Food and drinks Transfer

Payment Registration EUR 7, Included – entrance fee, guide, transport Not included. At your own expense By own cars / transport provided by organizers From Rudice to the parking place 10 km At check in before tour, cash only Book together with registration for the ECRA meeting https://caverescue.eu/registration-form-ecrm-2022/

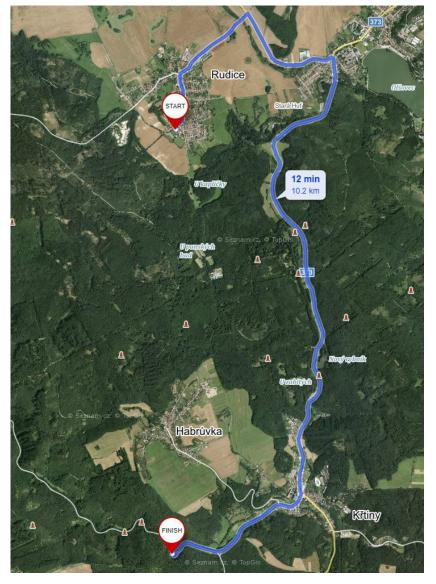
Cave Tour: Walk time to the cave Time in cave Temperature in cave Equipment needed GPS: Parking, Cave Entrance Link

Approx 1 min from the parking 1,5 h 7° C None

49.2911658N, 16.7238778E https://visit.caves.cz/en/cave/jeskyne-vypustek

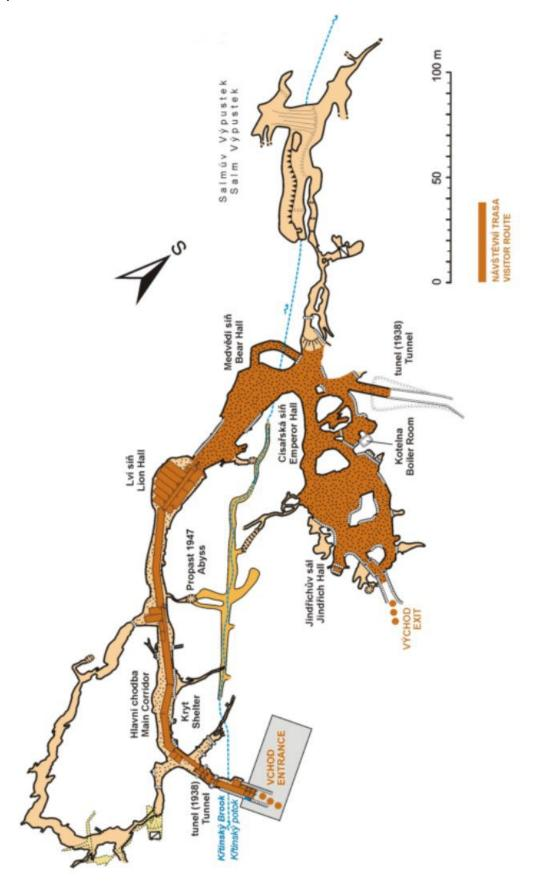


#### From Rudice to the parking place:





Cave map:





#### Ex-03 Rudické propadání Cave – Sporty Tour

Tour-Id Excursion Title Date Highlights	Ex-03 (Variant A or B) Rudické propadání Cave Thursday, 29.09.2022 Water passages / underground canyoning, interesting stalactite decoration
Meeting point	Rudice – Info Point
Departure Time	9:00
Back at the starting point	15:00
Variant A or B	The visit you can do in one of two levels difficulty of caving
Note	In case of rainy weather these excursions cannot be carried out! In this case we will offer alternative excursions.
Short description	The Rudické propadání is connected to the Býčí skála cave and together they form the 2nd largest Czech cave with a length of 13 kilometers. The Jedovnický creek plunges to a depth of 90 metres and forms a system of waterfalls underground, which freeze in winter and form icefalls. The sinking has attracted cavers to explore since 1802. After descent circa 90 m – Variant A on dry shafts on ladders, Variant B thought the water stream (the biggest waterfall is 35 m high) visitors will reach the main cave corridor. In this main corridor formed as high canyon, the visitors will move on the active flow of the wild waters of the Jedovnický creek, with the help of hanging ladders and rope traverses. Above the underground river, sometimes more than 100 m over it, there was found a labyrinth of chimneys and horizontal passages which, together with rich dripstone decoration, is a proof of the unending process of karstification.



Food and drinks Accommodation Transfer Payment Not included. At your own expense. Water in cave isn't drinkable No overnight stay during the tour By foot 15 min from Rudice At check in before tour, cash only



Registration	Book together with registration for the ECRA meeting https://caverescue.eu/registration-form-ecrm-2022/
Cave Tour:	
Walk time to the cave	Approx 15 min. from Rudice
Time in cave	5-6 h
Temperature in cave	7° C
Denivelation of the cave	140 m

Variant A – Upper Entrance – Dry shafts by ladders		
Difficulty	Medium	
Duration (total)	5-6 h	
Equipment needed	Equipment for waist-high in water walking (neoprene socks),	
	alternatively we can provide high rubber boots (limited amount),	
	SRT kit for self-protection on fixed ladders	
	➔ Is to be brought along yourself	
Max. number of participants	Max 20	
Price	EUR 20, Included – guide service and collective material	

Variant B – Lower Corridor – Underground Canyoning		
Difficulty	Medium+	
	Abseiling underground canyon, swimming in the active flow of the	
	stream	
Duration (total)	6 h	
Equipment needed	Complete SRT equipment, complete wetsuit (neoprene) is strongly recommended	
	➔ Is to be brought along yourself	
Max. number of participants	Max 10	
Price	EUR 30, Included – guide service and collective material	

#### GPS:

Entrance of the cave 49.3327511N, 16.7338764E (Lower Corridor)





From parking to cave entrance – Lower Corridor:



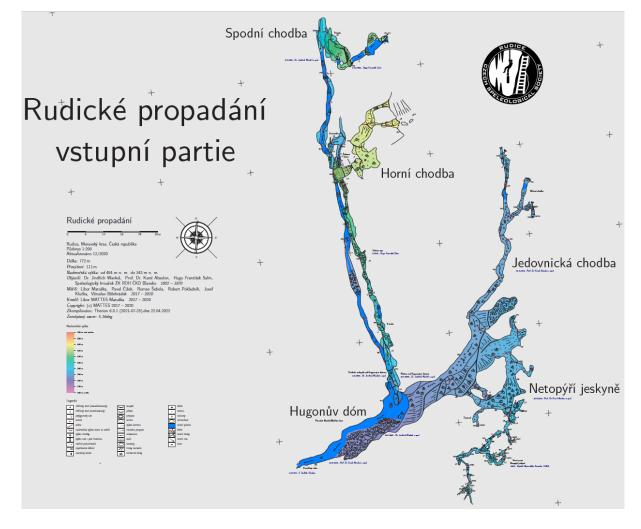


Cave map – plan (only the part visited during the excursion):



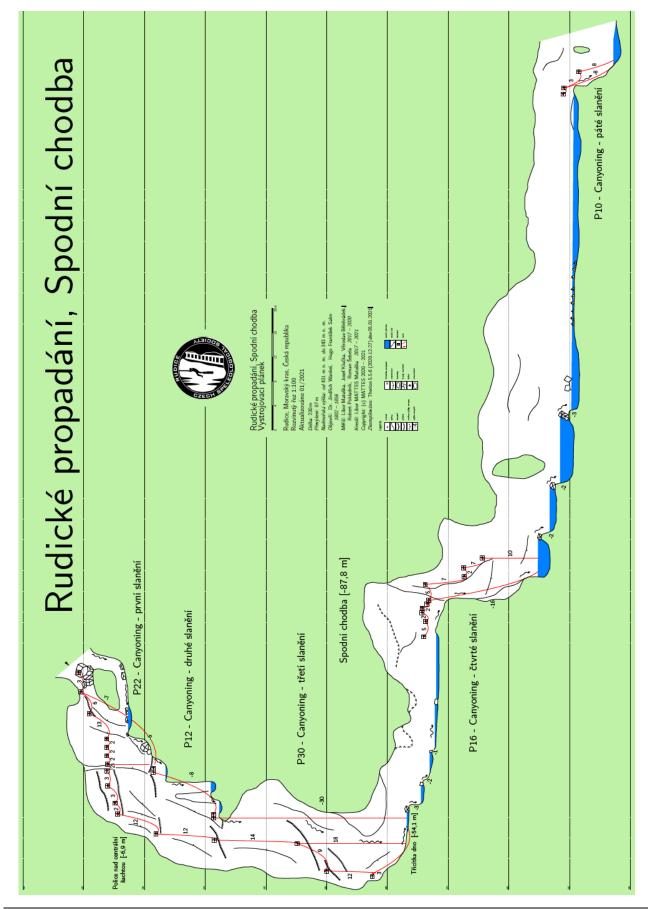


#### Cave map - plan - entrance part:





Cave map – profile – Lower Corridor – Underground Canyoning:





#### Ex-04 Punkva Caves & Macocha Abyss – Show Cave

Tour-Id Excursion Title Date Difficulty Duration (total) Highlights Meeting point Departure Time Back at the starting point Max. number of participants Short description Ex-04 Punkva Caves & Macocha Abyss Thursday, 29.09.2022 Show cave & short trip 3,5 h Macocha abbys 138m, boat trip in cave Rudice – Info Point 09:30, guided entry to the cave is at 11:00 13:00 54

Punkva Caves are part of the largest cave system in the Czech Republic – Amateurs' Cave. The caves were being discovered in years 1909-1933 by an important group led by Karel Absolon. The tour begins in the Front Dome where the visitors pass the Guardian, a 4 meters long stalactite, then cross the bridge to the Mirror pond which mirrors the Upside-down umbrella, Two owls, Castle on the rock, or Turkish minaret. Afterwards, you will enter the Reichenbach Dome. Richly decorated Stalagmite corridor further continues to the Back Dome and further to the hall of the Angel, a monumental column of unique shapes. A tunnel corridor will lead you right to the bottom of the abyss. You will be amazed by the view of the 138.5 meters high wall. From the bottom of the Macocha Abyss the visitors begin the boat ride with a stop in Masaryk Dome with lovely dripstone decoration. A column named Husův sloup is the dominant of the place. After a short but magical break, it is only few more steps into the daylight.

#### Punkva Caves:







One of the possibilities to get out from the cave, optional :-)



Price	EUR 12
Included	Guide service, Entrance fee, Transport, and Parking fee
Not included	Price for Cable car – 90 CZK one way, 130 CZK return ticket
Food and drinks	Not included. At your own expense
Transfer	By own cars / transport provided by organizers
	From Rudice to the parking place 9 km
	From parking to cave entrance there are two possibilities:
	a) by foot approx 30 min.
	b) by the cable car approx 10 min.
	We recommend making at least one way by foot, to see famous
	abyss Macocha.
Payment	At check in before tour, cash only
Registration	Book together with registration for the ECRA meeting
	https://caverescue.eu/registration-form-ecrm-2022/
Cave Tour:	
Walk time to the cave	Approx 30 min. (walk) / 10 min. (via cable car)
Time in cave	70 min. including boat trip
Temperature in cave	7° C
Equipment needed	None





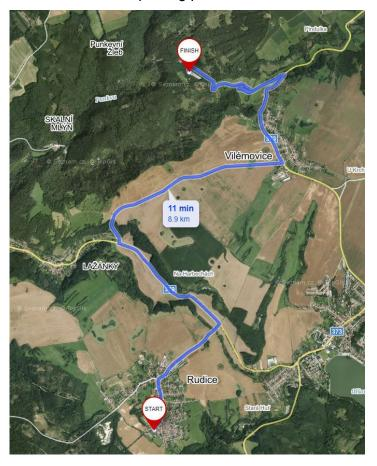
GPS:

Parking Entrance of the cave Link 49.3714344N, 16.7306792E 49.3710397N, 16.7257653E https://visit.caves.cz/en/cave/punkevni-jeskyne

Macocha Abyss:



From Rudice to the parking place:



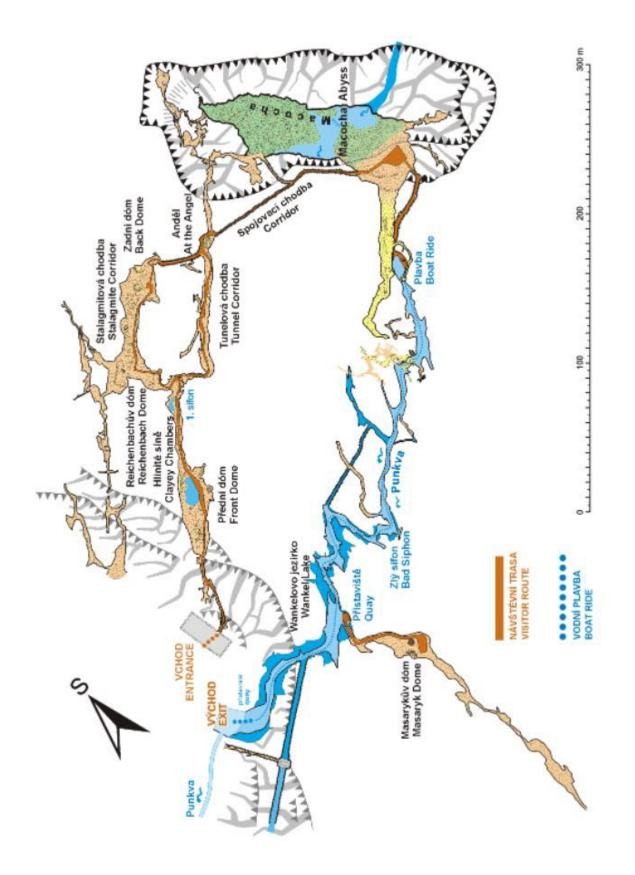


#### From parking to cave entrance:





Cave map:





### PARTNERS

General Directorate of Fire Rescue Service of the Czech Republic https://www.hzscr.cz/hasicien/default.aspx

Fire Rescue Service of the South Moravian Region <a href="https://www.hzscr.cz/hasicien/">https://www.hzscr.cz/hasicien/</a>

Rudice Village https://rudice.cz/

South Moravian Region https://www.kr-jihomoravsky.cz/

A unit of the Rudice Volunteer Fire Brigade http://sdh.rudice.cz/

Cave Administration of the Czech Republic https://visit.caves.cz/en

# **ORGANISING COMMITTEE**

Libor MATUŠKA, Head of the Local Organizing Committee Head of Moravia region, CRS CSS, Czech Republic Roman ŠEBELA, Member of the Local Organizing Committee Head of Cave Rescue Service, CRS CSS, Czech Republic Sebastian KOVAČIČ, Member of the Local Organizing Committee Deputy Head of the Moravia Region, CRS CSS, Czech Republic Dinko NOVOSEL, President of ECRA Hrvatska Gorska Služba Spašavanja / HGSS, Croatia Werner ZAGLER, Vice President of ECRA Höhlenrettungsverbund Deutschland / HRVD, Germany Kurt DENNSTEDT, General Secretary of ECRA Österreichische Höhlenrettung / ÖHR, Austria Giuseppe CONTI, Chairperson of the Technical Commission Corpo Nazionale Soccorso Alpino e Speleologico / CNSAS, Italy e-mail: technical-commission@caverescue.eu Denes Akos NAGY, Interim Chairperson of the Medical Commission Hungarian Cave Rescue Service / HCRS, Hungary e-mail: medical-commission@caverescue.eu Katrin HABEGGER, Vice Chairperson of the Medical Commission Speleo Scours Swiss / SSS, Switzerland

e-mail: medical-commission@caverescue.eu

**Robert ANZIC**, Chairperson of the Cave-diving Commission Jamarska Reševalna Služba Slovenije / JRS, Slovenia e-mail: <u>cavediving-commission@caverescue.eu</u>





jiho<mark>m</mark>oravský kraj









Werner ZAGLER, Chairperson of the Passage Enlargement Commission Höhlenrettungsverbund / HRVD, Germany e-mail: <u>pec@caverescue.eu</u>

Antoniya VLAYKOVA, Responsible for ECRA web visibility Cave Rescue Bulgaria / CRB, Bulgaria e-mail: web@caverescue.eu

# CONTACTS

Dinko NOVOSEL, President of the ECRA		
e-mail: president@caverescue.eu		

Phone: +385 91 517 94 31

Werner ZAGLER, Vice President of the ECRA e-mail: <u>vice-president@caverescue.eu</u>

Phone: +49 151 750 41 557 +49 89 856 1328 (landline)

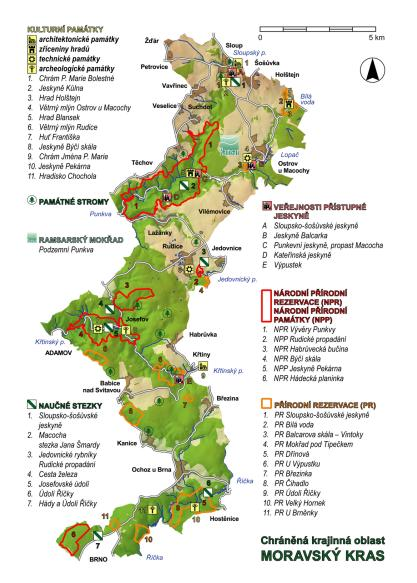
Kurt DENNSTEDT, General Secretary of the ECRA e-mail: <u>general-secretary@caverescue.eu</u> Phone: +43 680 230 00 25

> Libor MATUŠKA, Head of the Local Organizing Committee Kurt DENNSTEDT, General Secretary June 21<sup>st</sup>, 2022



#### **APPENDIX 1 – The Region of Moravian karst**


The Moravian Karst is the largest and most karstic area in the Czech Republic. The karst area occupies a strip of Devonian limestone north of Brno. The character of the local landscape is given by the plateaus with several holes that separate the deep canyon-like gutters. Most of the water that flows from the non-karst part of the Drahanská Highlands disappears at the limestone boundaries in dives underground, where it has created complex cave labyrinths during its long geological development. The northern part of the Moravian Karst is drained by the river Punkva and its sources. There is a cave system **Amatérská Cave**, which measures almost 44 km with the adjoining caves, which makes it one of the largest cave systems in Central Europe. In the central part of the Moravian Karst, the main cave system is the 12 km long **Rudické propadání – Býčí skála**. The most famous cave in the southern part of the karst is the **Ochozská Cave** with a length of almost 2 km. Today, there are over 1,100 caves in the Moravian Karst.



In many of them, evidence of long-extinct life and the development of human society is preserved. The oldest settlement of the Moravian Karst by a Neanderthal man from 120,000 years ago is documented in the **Kůlna cave**. The findings of engravings of horses and bison on horse ribs from the **Pekárna cave** are also remarkable. They were created by horse and reindeer hunters and are estimated to be between 11,000 and 13,000 years old.



Caves are also a major magnet for tourism. **The Punkevní, Kateřinská, Balcarka, Výpustek and Sloupsko-šošůvské caves** are open to the public with an annual attendance of approximately 400,000 people.






#### Show caves in Moravian karst (without being offered for excursions):

The Moravian Karst (Moravský kras) is a protected karst landscape area north of Brno in the South Moravian Region of the Czech Republic. It encompasses a number of notable geological features, including about 1100 caves and abysses. It covers an area of about 96 km<sup>2</sup>. Five of the cave systems (Punkva Caves, Balcarka Cave, Kateřinská (Catherine) Cave, Výpustek Cave and Sloup-šošůvka Caves) are open to the public.

**Balcarka** is a two-story underground labyrinth of passages, fissures and caves. The entrance portal of the cave is a significant paleonthological and archaeological locality. It is a place where bones of Pleistocene animals have been found as well as stone and bone instruments and fireplaces of people of the Early Stone Age. Caves can boast of unique, very rich, varied and colorful stalactite and stalagmite decorations.



The entry to the **Kateřinská (Catherine) Cave** can be found in the deep Canyon of Suchý Žleb. The Main Dome has been known for ages. With the size of 96 x 44 x 20 m it is the largest underground dome open to the public in the Czech Republic. For its excellent acoustics the dome is occasionally used for concerts. The beauties of the cave include a stalagmite named Witch and a Bamboo Forest, a group of rare, several meters high stick-shaped stalagmites.

**Sloupsko-šošůvské Caves** are a large complex of underground domes, passages, abysses, where cave animal bones (bear, lion, hyena) have been found. Passage named Elizabeth Cave with a rich dripstone decoration has also an excellent acoustics. The Nagel Abyss, 80 meters deep, is the greatest underground abyss in the Czech Republic. From the two platform-bridges the visitors can look down towards the bottom. A tour also includes world-famous archeological site Kůlna Cave, where a part of Neanderthal man's skull, about 120 000 years old, has been found.

Booking visit of the caves: https://moravsky-kras.caves.cz/en



Korēpruské
Bozkovské
<

Positions of show caves in the Czech republic especially (red circle) in Moravian karst:

**Dům přírody Moravského krasu** (The Moravian Karst House of Nature): <u>https://www.dumprirody.cz/en/moravsky-kras/</u>





#### **APPENDIX 2 – Rudice in Moravian karst**

Rudice (district Blansko), Moravian karst, Czech Republic  $\rightarrow$  <u>Google Maps</u>  $\rightarrow$  <u>https://www.rudice.cz</u>



Rudice is a village with an iron and mining tradition, the origin of which dates to 1247. It lies in the central part of the Moravian Karst at an altitude of 490 to 530 m. The surroundings of Rudice are among the most romantic places in the Moravian Karst.




The windmill is a natural feature of the village. It houses a museum of village history, mining and metallurgy, and a permanent exhibition of speleology and mineralogy. The exhibition has been supplemented by a 3D video projection, which will show visitors the beauties of the Rudice area and especially the Rudice underground in a breathtaking 3D view.





The cave system Rudické propadání – Býčí skála in the Moravian Karst is the second longest in the Czech Republic, the overall length of the system is 12 km. In a huge massif of Devonian limestone is situated the deepest vertical cave of the Czech Republic the 153m deep shaft Rudická Propast. The cave creek Jedovnický potok falls in waterfalls (the biggest is 35 m high) to a depth of 86m; it has formed high canyons, huge rooms as well as places very difficult to pass through. Above the underground river, sometimes more than 100 m over it, there was found a labyrinth of chimneys and horizontal passages which, together with rich dripstone decoration, is a proof of the unending process of karstification.

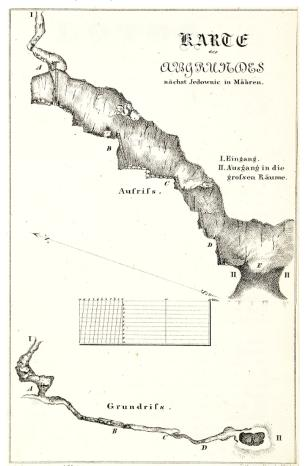
The cave system leads directly below the village Rudice, and the so-called Rudice Dome is situated almost exactly 200m below the House of Culture (place of the meeting).



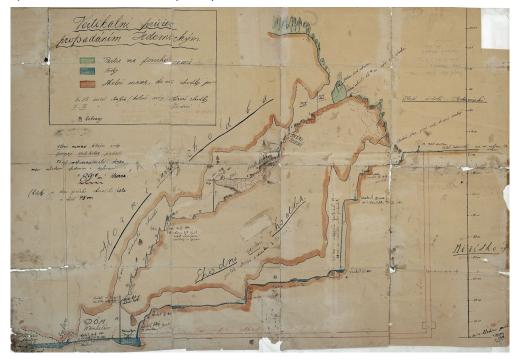


The history of discovering this underground area is one of the most dramatic in the exploration of the Moravian Karst. The first successful explorer was Count Hugo Salm as early as 1802.

Rudické propadání – Alois Medritzer (1860):



Rudické propadání – Karel Absolon (1906):





#### APPENDIX 3 – 40 years of CRS CSS 1982 – 2022

Cave Rescue Service of the Czech Speleological Society was founded in 1982. This year we are celebrating 40 years since our founding. During the ECRA Meeting in the Czech Republic, we would like to celebrate our anniversary with you.







### **APPENDIX 4 – Alternative accommodation**

Car camp Olšovec, Jedovnice – <u>https://www.olsovec.cz/</u>

Available is cottage or apartment.



Guesthouse Olmeca - https://penzionolmeca.estranky.cz/



If you are interested, contact Helpdesk as soon as possible.

Our advance booking is valid until June 30<sup>th</sup>, 2022.

We cannot guarantee this accommodation after this date. Accommodation capacity is limited.



#### **APPENDIX 5 – Auspices of the General Directorate of Fire Rescue Service of the Czech Republic**



Ministerstvo vnitra generální ředitelství Hasičského záchranného sboru

#### genmjr. Ing. Vladimír Vlček, Ph.D., MBA generální ředitel

V Praze dne 13. ledna 2022

Vážený pane Šebelo,

blahopřeji Vám k letošnímu jubileu Speleologické záchranné služby České speleologické společnosti. Je pro Vás jistě velkou ctí, že své čtyřicetileté úsilí záchranářů můžete představit právě na Mezinárodním setkání speleologických záchranných služeb pořádaném Evropskou asociací speleologických záchranných služeb a právě v České republice.

Skutečnost, že se akce zúčastní velké množství především evropských odborníků reprezentujících záchranářské úsilí v podzemí, je velmi inspirativní a výměna cenných zkušeností bude jistě nejen pro Vás výzvou v další činnosti.

Spolupráce mezi Hasičským záchranným sborem České republiky a Speleologickou záchrannou službou České speleologické společnosti je tradiční a já bych na ni rád navázal převzetím záštity na zmíněné podzimní akci, která se, doufejme, v této nelehké době uskuteční. Věřím, že mi i mé pracovní povinnosti dovolí a setkání se budu moci osobně zúčastnit.

S pozdravem

genmjr. Ing. Vladimír Vlček, Ph.D., MBA generální ředitel Hasičského záchranného sboru České republiky

Roman Šebela náčelník Speleologické záchranné služby Česká speleologická společnost Na Březince 14 150 00 Praha 5

Elektronický podpis - 14.1.2022 Certifikát autora podpisu : Jméno : Vladimír Vlček Vydal : PostŠignam Qualified CA 4 Platnost do : 16.12.2022 13:37:27:000 +01:0



#### APPENDIX 6 – Auspices of the Governor of the South Moravian Region



#### Mgr. Jan GROLICH

přebírá

záštitu

hejtmana Jihomoravského kraje

nad

## mezinárodním setkáním speleologických záchranných služeb

spolupořádanou

Evropskou asociací speleologických záchranných služeb

> a Speleologickou záchrannou službou České speleologické společnosti

ve dnech 30. září až 2. října 2022

V Brně dne 1. března 2022



## **APPENDIX 7 – Auspices of the Union Internationale de Spéléologie**



Zdeněk Motyčka UIS Vice – President of Administration Titov trg 2 6230, Postojna - Slovenia Email: <u>z.motycka@mediform.cz</u>

Czech Speleological Society Cave Rescue Service Na Březince 1513/14, 150 00 Praha 5 Czech Republic

23 March 2022

To: Roman Šebela, Head of Cave Rescue Service of the Czech Speleological Society

Dear Mr. Šebela,

I would like to kindly inform you, that the Bureau of the International Union of Speleology (UIS), granted patronage of UIS for the European Cave Rescue Meeting organized by Cave Rescue Service of the Czech Speleological Society on behalf of ECRA - the European Cave Rescue Association in Rudice in the Moravian Karst, from September 29th till October 2nd, 2022.

Sincerely yours

Zdeněk Motyčka Vice - President Union Internationale de Spéléologie

> Union Internationale de Spéléologie · Founded in 1965 Titor trg 2 - 6230, Postojna - Slovenia · <u>www:uis-speleo:org</u>



### NOTES

# 15<sup>th</sup> European Cave **Rescue Meeting**

Rudice, Moravian karst, Czech Republic 28. - 29.9.2022

- Archive Rudice village
- Ivo Stejskal
- Libor Matuška
- Marek Audy
- Radek Husák
- Photographers Roman Šebela
  - Zita Matušková
  - Petr Polák







